# Smallholder farmers' perceptions and adaptation strategies to climate change risks in northwest Ethiopia

Aimro Likinaw

Department of Geography and Environmental Studies, Dilla University, Dilla, Ethiopia

Woldeamlak Bewket Department of Geography and Environmental Studies, College of Social Sciences, Addis Ababa University, Addis Ababa, Ethiopia, and

Aragaw Alemayehu Department of Geography and Environmental Studies, Debre Berhan University, Debre Berhan, Ethiopia

#### Abstract

**Purpose** – The purpose of this paper was to examine smallholder farmers' perceptions of climate change risks, adaptation responses and the links between adaptation strategies and perceived/experienced climate change risks in South Gondar, Ethiopia.

**Design/methodology/approach** – This paper used a convergent mixed methods design, which enables us to concurrently collect quantitative and qualitative data. Survey data was collected from 352 households, stratified into Lay Gayint 138 (39%), Tach Gayint 117 (33%) and Simada district 97 (28%). A four-point Likert scale was used to produce a standardised risk perception index for 14 climate events. Moreover, using a one-way analysis of variance, statistical differences in selecting adaptation strategies between the three districts were measured. A post hoc analysis was also carried out to identify the source of the variation. The findings of this paper are supplemented by qualitative data gathered through focus group discussions and key informant interviews of households who were chosen at random.

Findings – The standardised climate change risk perception index suggests that persistent drought, delayed onset of rainfall, early termination of rainfall and food insecurity were the major potentially dangerous climate change risks perceived by households in the study area. In response to climate change

© Aimro Likinaw, Woldeamlak Bewket and Aragaw Alemayehu. Published by Emerald Publishing Limited. This article is published under the Creative Commons Attribution (CC BY 4.0) licence. Anyone may reproduce, distribute, translate and create derivative works of this article (for both commercial & non-commercial purposes), subject to full attribution to the original publication and authors. The full terms of this licence may be seen at http://creativecommons.org/licences/by/4.0/ legalcode

This paper forms part of a special section "Climate change adaptation and mitigation measures at local and national levels for sustainable development", guest edited by Dr Minhaz Farid Ahmed.

The authors would like to thank Dilla University and Addis Ababa University for providing financial support for the data collection and write-up of the manuscript. The authors also extend their sincere thanks to all the data collectors and farmers who took part in the surveys for the study. The authors are also very grateful to the National Meteorological Agency of Ethiopia for providing rainfall and temperature data.

Disclosure statement: the authors declare no conflict of interest.

Adaptation strategies to climate change risks

# 599

Received 1 January 2022 Revised 28 July 2022 Accepted 4 October 2022



International Journal of Climate Change Strategies and Management Vol. 15 No. 5, 2023 pp. 599-618 Emerald Publishing Limited 1756-8892 DOI 10.1108/[JCCSM-01-2022.0001 risks, households used several adaptation strategies such as adjusting crop planting dates, crop diversification, terracing, tree planting, cultivating drought-tolerant crop varieties and off-farm activities. A Tukey's post hoc test revealed a significant difference in off-farm activities, crop diversification and planting drought-tolerant crop types among the adaptation strategies in the study area between Lay Gayint and Simada districts (p < 0.05). This difference reconfirms that adaptation strategies are location-specific.

**Originality/value** – Although many studies are available on coping and adaptation strategies to climate change, this paper is one of the few studies focusing on the linkages between climate change risk perceptions and adaptation responses of households in the study area. The findings of this paper could be helpful for policymakers and development practitioners in designing locally specific, actual adaptation options that shape adaptation to recent and future climate change risks.

Keywords Climate change risk perception, Adaptation strategies, Smallholders, South Gondar, Ethiopia

Paper type Research paper

#### 1. Introduction

Worldwide climate change risks are increasing, and agriculture remains one of the most vulnerable sectors (Ado *et al.*, 2019; Alves *et al.*, 2020; Getahun *et al.*, 2021) causing stress on food supply systems in different parts of the world (Gebru *et al.*, 2020). Smallholder farmers are particularly vulnerable to climate change impacts (Antwi-Agyei and Nyantakyi-Frimpong, 2021; Berger *et al.*, 2017; Fahad and Wang, 2018; Marie *et al.*, 2020; Mulwa *et al.*, 2017). Climate change has the greatest impact in the developing world because of their low adaptive capacity and lack of access to alternative means of livelihood (Ali and Erenstein, 2017; Fahad and Jing, 2018):

In the context of the assessment of climate impacts, the term risk is often used to refer to the potential for adverse consequences of a climate-related hazard, or of adaptation or mitigation responses to such a hazard, on lives, livelihoods, health and well-being, ecosystems and species, economic, social, and cultural assets, services (including ecosystem services), and infrastructure. [Intergovernmental Panel for Climate Change (IPCC), 2018]

Ethiopia has been identified as one of the most vulnerable developing countries to climate change risks (Paul *et al.*, 2018). Ethiopia's vulnerability stems from the country's heavy reliance on rainfed agriculture (Paul *et al.*, 2018), and the sector's performance is strongly linked to the rainfall pattern (Gebru *et al.*, 2020). Food shortages and, in the worst-case scenarios, famines result from rainfall shortages or changes in seasonal patterns. Climate-related disasters such as droughts, floods and rainfall variability have contributed to the country's reliance on food aid.

The South Gonder Zone (the present study area) in the northwest highlands of Ethiopia is highly vulnerable to climate change and variability. In contrast to the overall decrease in rainfall, Likinaw *et al.* (2022) noted that the mean seasonal and annual minimum and maximum temperatures in Lay Gayint, Tach Gayint and Simada districts showed a significant increasing trend. A recent study has revealed that climate variability has a considerable negative effect on crop production in this area (Getachew, 2018). Moreover, Bewket and Alemu (2011) observed a considerable reduction in crop production and the length of the growing period because of the late onset and early cessation of rainfall in the Abay and Baro-Akobo River Basins of Ethiopia. Several studies have highlighted on the importance of understanding risk perceptions and adaptation measures used at the household level to facilitate planned adaptation interventions (Abid *et al.*, 2016; Ahmed *et al.*, 2021). Adaptation practices are an important component of farmers' climate risk management strategies and are closely linked to their risk perceptions (Dorward *et al.*, 2020; Khanal *et al.*, 2018, 2021).

The linkage between climate change risk perceptions and adaptation responses is, however, complex, because it involves combining behavioural elements from belief formation with outcome assessments resulting from actions and weather events (Van der Linden, 2017). Understanding and identifying the climatic factors that farmers consider when framing their

600

15.5

**IICCSM** 

views on climate change is critical (Tripathi and Mishra, 2017; Zamasiya et al., 2017). A study conducted by Tesfave and Seifu (2016) identified six major adaptation strategies in the eastern Hararghe Zone (eastern part of Ethiopia) such as adjusting crop planting dates and using drought-tolerant crop types, among others. Another study found that the most common adaptation measures in the central highlands of Ethiopia included adjusting crop planting dates, soil and water conservation, crop diversification, tree planting and soil fertility management (Alemayehu and Bewket, 2017). Gebru et al. (2020) found that adaptation strategies in eastern Tigray include soil and water conservation, water harvesting, compost preparation to increase soil fertility, tree planting and changing the quantity of land under cultivation. Likewise, Bewket (2012) revealed that adaptation measures used in crop production comprise diversification of crops, changes in the types and varieties of crops produced and adjusting the agricultural calendar in the central Highlands of Ethiopia. A previous study in Gonder Zuria district, northwest Ethiopia, found that mixed farming, mixed cropping, adjusting crop planting dates, use of drought-resistant crop varieties and application of soil and water conservation measures were the most commonly used adaptation strategies (Marie et al., 2020).

Most of the available studies are focused on coping and adaptation strategies, giving little or no attention to the linkages between climate change risk perceptions and the coping and adaptation responses of farmers. Unlike the previous studies, this study attempts to assess the linkages between climate change risk perceptions and adaptation responses of households in the study area. Also, we used a standardised index-based metric to assess households' views of climate change risk and their adaptation practices. The general objective of this study was to explore climate change risk perceptions and adaptation strategies practiced by smallholder farmers in the northwest highlands of Ethiopia. The specific objectives were to:

- · assess climate change risk perceptions of households;
- · describe adaptation strategies used by the households; and
- examine the linkage between adaptation strategies and perceived or experienced climate change risks.

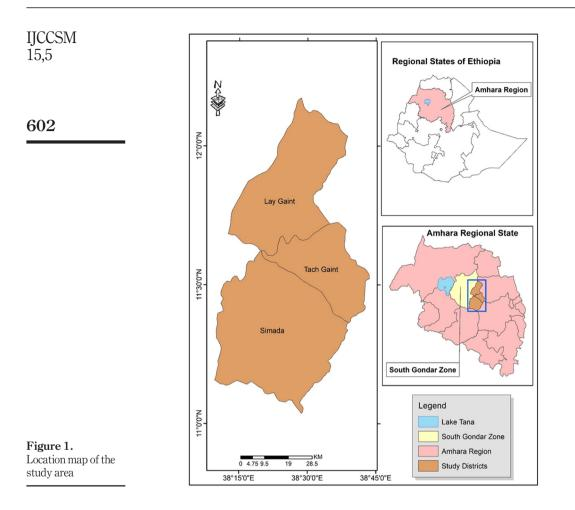
In the following section, we present a description of the study area and materials and methods of the study, followed by the results and discussion section. The final section contains the conclusion.

#### 2. Methodology

#### 2.1 The study area

The study area covers three districts (*woredas* in Amharic), namely, Lay Gayint, Tach Gayint and Simada in the South Gondar Administration Zone of the Amhara National Regional State of Ethiopia (Figure 1). Lay Gayint is in the *High Dega* (3,200–3,700 m asl) agroecological zone, and Tach Gayint and Simada are in the *Dega* (2,300–3,200 m asl) and *Woyna Dega* (1,500–2,300 m asl) agroecological zones, respectively (Hurni *et al.*, 2016). According to information obtained from the district administration offices, about 32% of the total area of the three districts is mountainous, 53% is rugged topography, 10% is plain land and 5% is dissected valley. Based on the FAO soil classification system, Vertisols, Nitosols and Chernozems cover about 32%, 29% and 28% of the districts, respectively. The remaining 11% is covered by other soil types. The study area is a highly deforested part of the country, which is because of a long history of settlement and cultivation, overgrazing and other socioeconomic and policy-related factors (Getachew, 2018). The current land cover is dominated by extensive cultivation and shrub lands. Simada and Tach Gayint have

Adaptation strategies to climate change risks



annual rainfall averages of 788 and 820 mm, respectively, while Lay Gayint has a rainfall average of 1,096 mm. The average annual temperature in Lay Gayint is  $14.4^{\circ}$ C,  $18.2^{\circ}$ C in Simada and  $14.7^{\circ}$ C in Tach Gayint.

The farming system is mixed crop-livestock, characterised by continuous and intensive cropping. Barley (*Hordium vulgare*), wheat (*Triticum aestivum*), tef (*Eragrostis tef*) and maize (*Zea mays*) are the main cereals grown in the area. Cattle, goats, sheep and equines are the livestock raised. The contribution of livestock to the livelihood of the people is constrained partly by the prevalence of livestock diseases (Getachew, 2018). Agricultural productivity is affected by its dependence on unreliable rainfall among other factors.

#### 2.2 Research design

The study adopted a convergent mixed methods design. The design enables researchers to concurrently collect quantitative and qualitative data, analyse them separately and then compare the findings to determine whether they corroborate or contradict one another (Creswell and Creswell, 2018). The key assumption of this method is that both qualitative and

quantitative data provide different types of information-often detailed views of participants qualitatively and scores on instruments quantitatively, and together, they provide results that should be the same. Hence, quantitative research methods were used to collect and analyse households' perceptions of climate change risks and adaptation responses using a household survey. Moreover, perceptions of households related to climate change risks and adaptation responses were also collected and analysed by qualitative research methods using key informant interviews (KIIs) and focus group discussions (FGDs).

#### 2.3 Sampling procedure and sample size

We used a multi-stage sampling technique, where a combination of purposive and random sampling techniques was applied for selecting study area and sample households, respectively. First, Lay Gayint, Tach Gayint and Simada districts were selected purposively from the South Gondar Zone districts. These three districts represent some of the areas most frequently affected by climate extremes in the South Gondar Zone and the Amhara Region at large. They also represent the three important agroecological zones in the country, that is, the *High Dega, Dega* and *Woina Dega*.

In the second stage, three *Kebeles* (one from each district and agroecological zone) were selected randomly with the assumption that households in each agroecological zone will have differences in their livelihood assets and strategies, traditional knowledge and skills and that this will result in different perceptions and adaptation responses to climate change and variability. Because climate change will have different effects in different agroecological zones, farmers in different zones often use different adaptation strategies (Belay *et al.*, 2017).

In the third stage, sample households from each sampled *Kebele* were identified. The sampling frame or lists of households were obtained from the sample *Kebele* Administration offices. The sample size of the study was determined following Kothari (2004) as follows:

$$n = \frac{Z^2 * p * q * N}{e^2(N-1) + Z^2 * p * q}$$

where n = sample size; N = total number of households; p = 0.5 the sample proportion reliability and q = 1 - p (0.5); e = 5% the margin of error/acceptable error considered; and Z = 1.96 is the critical value for the 95% confidence interval.

The required sample size (n) from the total 4,203 households (1,644, 1,404 and 1,155 households from Lay Gayint, Tach Gayint and Simada, respectively) was, therefore, 352. Sample size for each *Kebele* was determined to be proportional to the respective population sizes; hence, it was 138, 117 and 97 in Lay Gayint, Tach Gayint and Simada, respectively. Then, households were selected using simple random sampling.

#### 2.4 Sources of data and methods of collection

Data for the study was collected from both primary and secondary sources. Primary data was gathered through household surveys, FGDs and KIIs. The primary data consists of socio-demographic characteristics of households, perceptions of households about climate-related risks and adaptation strategies. The study also used secondary data from Meteorological Stations (rainfall and temperature datasets) from 1981 to 2018 so as to triangulate and compare findings with households' perceptions of climate change risks in the study area. We consider long experience in farming, voluntary participation in the discussion and knowledge about the impact of climate-related risks in the selection of KIIs and FGDs participants. In this regard, two FGDs, each with 8–12 members, and four KIIs were conducted in each kebele. The FGD participants varied in terms of sex and age. Four

Adaptation strategies to climate change risks

**IICCSM** KIIs were selected from each kebele purposively. The diversity of households in the FGDs and KIIs was maintained by consulting district experts. They were chosen through a 15.5 purposive sampling procedure, so they included both males and females aged between 25 and 75 with long-term knowledge of the area. The qualitative information collection from FGDs and KIIs was conducted to supplement the results of the survey. Unstructured interview guide checklists were prepared to frame the interview focused on the objectives of the study and allow flexibility for interviewees to talk freely as they wish. The information gathered comprises households' adaptation strategies against climate change risks in their farming activities.

The FGDs and in-depth interviews were guided by checklists that included topics on:

- ٠ How did they describe climate change risk?
- What were their thoughts on the role(s) of climate change risk adaptation responses?

The interview questions were pre-tested with some participants, and minor changes were made to adapt to local circumstances. The interviews were continued until saturation was attained, until topics were conveyed repeatedly and no new information was mentioned (Skovdal and Cornish, 2015). The qualitative data analysis included coding, searching for underlying concepts, developing themes and addressing major themes related to climate change risks and adaptation responses.

#### 2.5 Methods of data analysis

Descriptive statistics such as mean and percentage were used to summarise the socioeconomic, demographic characteristics and adaptation strategies of households.

Measurement of climate change risk perception is a complicated process that is influenced by social, cultural, economic and demographic factors (Hasibuan et al., 2020). Households' climate change risk perceptions are unique in that they allow for a distinction between actual real-world hazards, such as climate change, and intuitive evaluation of those dangers (Lai et al., 2021; Schneiderbauer et al., 2021). In the literature, several methods are used to understand climate change risk perceptions. The climate change risk perception index (SCCRPI) is widely used in studies on climate change risk perceptions (Ahmed *et al.*, 2021; Igbal et al., 2016; Sullivan-Wiley and Gianotti, 2017). The SCCRPI is a metric or index that is created by combining the probability or likelihood of risk events with the severity of risk event consequences (Aven, 2016; Li et al., 2018). As the risk perception is different from real or objective risk (Ahmed et al., 2021; Sullivan-Wiley and Gianotti, 2017), data in risk perception studies are mainly obtained by asking respondent's perceptions regarding risks using ordered qualitative scales where they can express their subjective views on incidence of climate change risk and, also, their concern regarding magnitude of the gain/loss caused by the risk rather than a detail measurement of probability or consequences (Cullen *et al.*, 2018: Frondel et al., 2017).

The households were asked to give their views on ten climate change risks to gain a thorough understanding of their relative perceptions of the ten chosen climate change risks. Similar methods have been used in the past to assess climate change risk perception (Alam et al., 2017; Sarker et al., 2020). In this study, we used a similar type of Likert scale to assess respondents' risk perceptions of climate change. Hence, a four-point Likert scale was adopted to estimate households' perception levels. Usually, the Likert scales are levelled as odd rather than even (they usually include five- or seven-point scales), but because of limited resources and the household's low educational attainment, we decided to limit the household's responses to a four-point Likert-scale. Furthermore, we included a four-point

scale to avoid having too many responses with a neutral response on personal risk assessment. However, our findings can still be used to gain a better understanding of households' views of climate-related risks. Similar studies made use of a four-point Likert scale (Ahmed *et al.*, 2021; Cortés *et al.*, 2021; Ndamani and Watanabe, 2017). The CCRPS and SCCRPI were calculated in this regard to gain a better understanding of how char dwellers perceive climate change risks.

We assigned values to each perception scale in an increasing order for ease of analysis, such as 0 for "no perception," 1 for "low perception," 2 for "medium perception" and 3 for "high perception." Households were asked to rate their opinions on 14 climatic event statements. The following equation was used to calculate a Climate Change Risk Perception Score (CCRPS):

```
Climate Change Risk Perception Score (CCRPS) = CCRPn*0 + CCRPl*1 + CRPm*2 + CCRPh*3
```

where CCRPn is the number of households with no risk perception, CCRPl is the number of households with a low-risk perception, CCRPm is the number of households with a medium risk perception and CCRPh is the number of households with a high-risk perception. Low risk perception was assigned to households who expressed little concern for climate change and low perceived exposure to its effects, whereas high risk perception was assigned to households who expressed little concern for climate change induces of households who expressed high concern and high perceived exposure to its impacts. In moderate risk perception, more measured statements about the severity and urgency of climate change were included.

As our sample was 138, 117 and 97 households for Lay Gayint, Tach Gayint and Simada districts, respectively, the CCRPS for any given climatic event could range from 0 to 414, 0 to 351 and 0 to 291; this means the lower boundary would be a minimum of 0, and the higher boundary would be a maximum of 414, 351 and 291 where 0 indicates a minimum level of risk perception and 414, 351 and 291 indicate a maximum level of risk perception. The CCRPS was then converted into a standardised index so that the results could be interpreted more easily. To standardise the CCRPS, we used the following equation:

Standardized Climate Change Risk Perception Index (SCCRPI) = (Total CCRPS Value)/(Respective Highest CCRPS Value)\*100

The total CCRPS value was calculated by multiplying individual perception values by total perception frequency for each climatic event, and the highest CCRPS value was calculated by dividing the total CCRPS value by the highest maximum boundary value and multiplying by 100. SCCRPI is a tool for understanding and categorising climate change risk perceptions (Ahmed et al., 2021). The SCCRPI value can range from 0 to 100, with 0 representing the lowest level of risk perception and 100 representing the highest level of risk perceived by households. Moreover, descriptive statistics were used to summarise information on adaptation responses to climate change risk. A one-way analysis of variance was used to assess if there were statistically significant differences in the selection of adaptation strategies between the districts. Differences between the districts were considered significant if they were statistically significant at the 0.05 level. The one-way analysis of variance test simply reveals the total difference between districts; it does not reveal which districts varied from one another. Hence, a post hoc analysis, Tukey's test, was conducted to identify the location of the difference. The meteorological data (rainfall and temperature) were analysed using linear regression to show the variability of rainfall and temperature data. In addition, Mann-Kendall trend test was computed to test for the presence of a trend in rainfall and temperature data over the period

Adaptation strategies to climate change risks IJCCSM 1981–2018. The Mann-Kendall trend test analysis of the climatic data was performed using R-software version 3.6.1. 15.5

## 3. Results and discussion

#### 3.1 Characteristics of sample households

Table 1 presents socio-demographic characteristics of the sample households in terms of sex, age, household size and education. The average age of the households was 43 years (range was 18–76 years). The average household size was 5, which is equal to the national average. Data on education indicated that 43%, 45%, 11% and 1% of households were illiterate in primary education (Grades 1-8), secondary (Grades 9-12) and college level.

## 3.2 Households' perception about climate change

To assess how households, perceive climate change, we asked them if they believed the temperature and rainfall in the area during the previous years had increased, decreased or

	Household characteristics ( $n = 352$ )	Lay Gayint	Tach Gayint	Simada	Mean
	Household heads proportion (%) Sex (%)	39	33	28	
	Male	93	82	79	85
Table 1.	Female	7	18	21	15
	Average age of respondents (years)	44	44	40	43
	Average household/family (persons) Education (%)	5	5	5	5
Socio-demographic	Illiterate	29	35	66	43
characteristics of	Primary education (1-8)	59	52	23	45
households in the	Secondary education (9-12)	12	13	8	11
study area	College and above	_	-	3	1

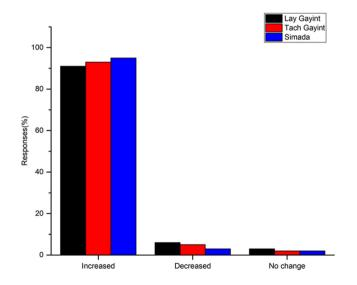
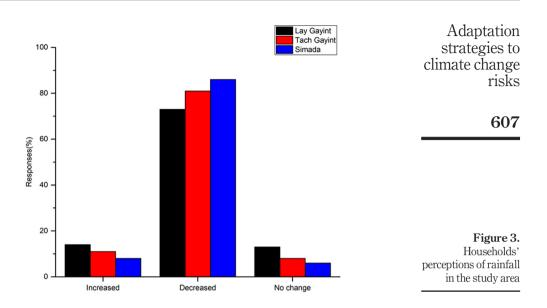


Figure 2. Households' perceptions of temperature in the study area

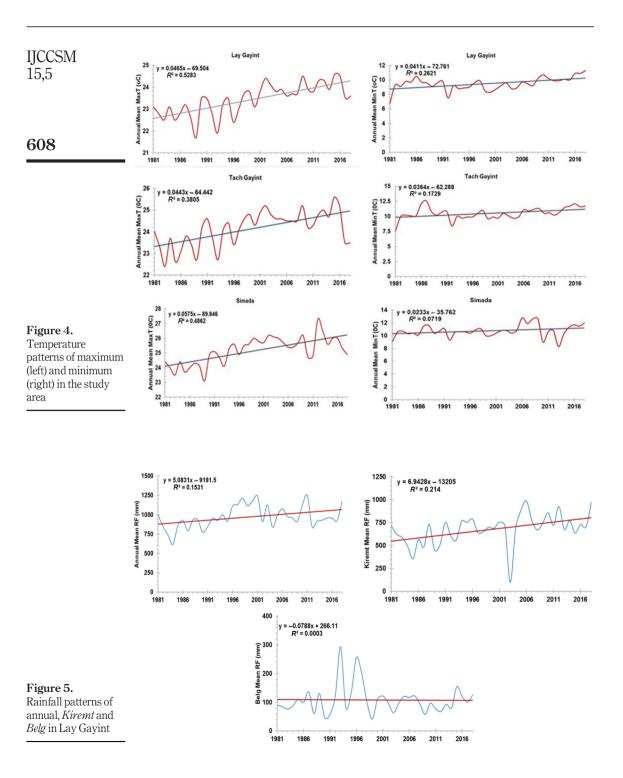
606

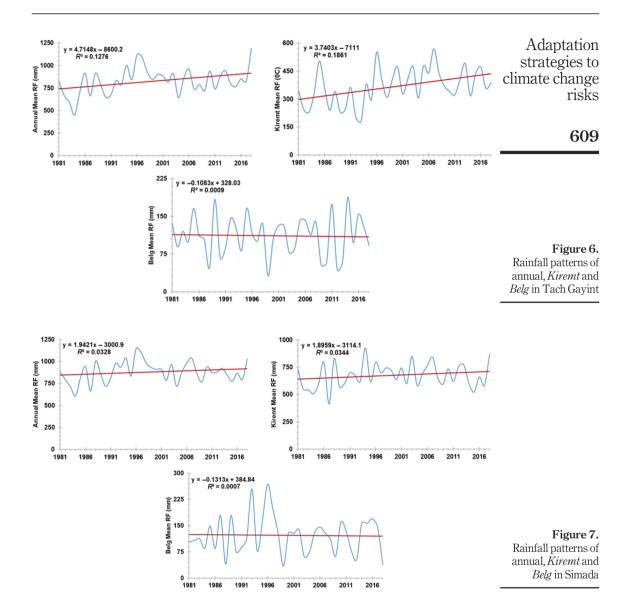


no change. The result indicates that the majority of households in the study area believed that the temperature and rainfall had increased and decreased, respectively, in the previous years. In Lay Gayint, Tach Gayint and Simada, respectively, 91%, 93% and 95% of households reported an increase in temperature. On the other hand, 73%, 81% and 86% in Lay Gayint, Tach Gayint and Simada, respectively, believed that rainfall was decreasing (Figures 2 and 3).

According to the findings of the FGDs and KIIs, households specifically reported temperature and rainfall variability, an increase in minimum (nighttime) and maximum (daytime) temperatures and a decrease in *Belg* rainfall (the minor rainy season). As a result, it has been found that households' perceptions of climate variability and trends are consistent with variations in minimum and maximum temperatures as well as rainfall in the *Belg* season. The annual and *Kiremt* rainfall (the major rainy season), however, revealed a discrepancy between household perceptions and meteorological analysis. The inconsistency of households' observation and meteorological data analysis is also reported by some studies (Behailu *et al.*, 2021; Mertz *et al.*, 2009; Sofoluwe *et al.*, 2011). In these studies, households observed a decrease in rainfall, while meteorological records showed increasing trends. The discrepancy might be because of the extreme value opinions of households and the constraint of average value analysis in meteorological data.

The observed meteorological data analysis confirmed how the households' perceived changes in temperature and rainfall. As a result, the observed data sets indicated that the minimum and maximum temperatures showed an increasing trend at a rate of 0.04 and 0.05°C/year, respectively, for Lay Gayint at a p = 0.05 level. At the p = 0.05 level, the regression coefficient in Simada revealed an upward trend at a rate of 0.02 and 0.06°C/year for the minimum and maximum temperatures, respectively. Moreover, the minimum and maximum temperatures showed an increasing trend at a rate of 0.04°C/year in Tach Gayint at a p = 0.05 level (Figure 4). The slope of the regression line for the *Belg* rainfall (minor rainy season) declined at a rate of 0.08, 0.11 and 0.13 mm/year for Lay Gayint, Tach Gayint and Simada, respectively, at a p = 0.05 level. On the other hand, annual and *Kiremt* rainfall





(major rainy season) showed increasing trends in all the study districts, but with high variability (Figures 5–7).

Moreover, seasonal and annual rainfall trends over the study area are examined using the Mann–Kendall trend test (Table 2). On the basis of the Mann–Kendall trend test, annual rainfall exhibited a significant increasing trend (7.89 mm/year) in Lay Gayint at p = 0.01 level and an increasing trend (7.00 mm/year) in Tach Gayint at p = 0.05 level, but a non-significant downward trend in annual rainfall was observed in Simada. At the seasonal level, *Kiremt* and *Belg* rainfall revealed a non-significant upward trend in Lay Gayint and

# IJCCSM<br/>15,5Tach Gayint. On the other hand, *Kiremt* and *Belg* rainfall revealed a non-significant<br/>downward trend in Simada.<br/>Similar to rainfall trend analysis, mean annual minimum and maximum temperature<br/>trends were calculated using Mann–Kendal trend test techniques. The Mann–Kendal trend<br/>test showed mean annual minimum temperature exhibited significant warming trends in<br/>Simada and Lay Gayint at p = 0.05 level but a non-significant increasing trend in Tach<br/>Gayint. Similarly, the trend of mean annual maximum temperatures exhibited significant<br/>warming trends at a p = 0.01 level in the study area (Table 3).

		Lay	Gayint	Tach G	ayint	Sim	ada
	Season and annual rainfall	$Z_{MK}$	β	$Z_{MK}$	β	$Z_{MK}$	β
Table 2.The Mann–Kendaltrend test values ofrainfall at seasonal	Belg Kiremt Annual	1.43 1.88 2.73	1.56 7.45 7.89***	-0.20 1.72 1.02	0.12 0.77 2.47	0.21 1.95 7.00**	-0.77 -0.57 1.13
and annual timescales	Notes: *, ** and *** signification standardised statistics of Man					ly. Abbreviati	ons: Z <sub>MK</sub> ,

		Lay	Gayint	Tach (	Gayint	Sir	nada
Table 3.	Temperature	$Z_{MK}$	β	$Z_{MK}$	β	$Z_{\rm MK}$	β
The Mann–Kendal trend test values of mean minimum and	Mean minimum annual temperature Mean maximum annual temperature	1.56 4.09	0.01** 0.03***	1.19 1.56	0.01 0.01	2.01 2.31	0.02** 0.02**
maximum annual temperatures	Notes: *, ** and *** significant at ( standardised statistics of Mann–Kendal				pectively.	Abbreviatio	ons: Z <sub>MK</sub> ,

	Climatic events	3	2	1	0	CCRPS	SCCRPI	Rank
	Recurrent drought	101	33	16	0	385	92.99	1
	Delayed onset of rainfall	100	28	17	0	373	90.09	2
	Early termination of rainfall	97	30	12	0	363	87.68	3
	Food insecurity	94	28	13	0	351	84.78	4
	Flood	62	25	13	2	249	60.14	5
	Soil fertility loss	61	24	11	1	242	58.45	6
	Drinking water scarcity	57	19	25	4	234	56.52	7
	Gulley formation	59	22	10	0	231	55.79	8
	Crop pests	48	4	47	2	199	48.06	9
	Frost	27	4	41	29	130	31.40	10
Table 4.	Human and livestock diseases	22	5	34	37	110	26.57	11
Climate change risk	Resource based conflict	18	3	32	36	92	22.22	12
U	Cultivated and grazing land encroachment	11	2	29	35	66	15.94	13
perception of households in Lay	Land slide	1	2	4	76	11	2.65	14
Gayint Notes: 0: No perception; 1: Low perception; 2: Medium perception; and 3: High perception						on		

# 3.3 Climate change risk perception of households

Tables 4–6 show climate change risk perceptions of households in the study area.

It is shown that in the Lay Gayint district, the likelihood of the occurrence of potentially dangerous climate change risks is most likely to be linked to persistent drought, delayed onset of rainfall, early termination of rainfall and food insecurity as reported by households (Table 4). As shown in Table 5, households in the Tach Gayint district perceived recurrent drought, food insecurity, delayed onset of rainfall and early termination of rainfall as potentially dangerous climate change risks. Moreover, recurrent drought, food insecurity, delayed onset of rainfall and early termination of rainfall were perceived as the major potentially dangerous climate change risks by households in Simada district (Table 6).

The variation of CCRPI for each climate event implies that households have heterogeneous perceptions of risk arising from the different climate events, which could be

Climatic events	3	2	1	0	CCRPS	SCCRPI	Rank
Recurrent drought	91	20	10	0	323	92.02	1
Delayed onset of rainfall	86	19	22	0	318	90.59	2
Food insecurity	89	19	9	0	314	89.46	3
Early termination of rainfall	85	16	23	3	310	88.31	4
Flood	56	14	23	2	219	62.39	5
Soil fertility loss	56	13	21	3	215	61.25	6
Drinking water scarcity	57	11	17	4	210	59.82	7
Gulley formation	54	12	21	1	207	58.97	8
Resource based conflict	53	12	14	3	197	56.13	9
Crop pests	43	13	16	2	171	48.71	10
Cultivated and grazing land encroachment	41	10	13	2	156	44.44	11
Human and livestock diseases	30	4	20	5	118	33.61	12
Frost	31	5	13	2	116	33.04	13
Land slide	1	2	5	78	12	3.41	14

Table 5. Climate change risk perception of households in Tach Gavint

Notes: 0: No perception; 1: Low perception; 2: Medium perception; and 3: High perception

Climatic events	3	2	1	0	CCRPS	SCCRPI	Rank	
Recurrent drought	60	40	15	0	275	94.50	1	
Food insecurity	59	39	16	0	271	93.13	2	
Delayed onset of rainfall	59	41	9	0	268	92.09	3	
Early termination of rainfall	58	42	2	0	260	89.34	4	
Cultivated and grazing land encroachment	56	41	3	0	253	86.94	5	
Flood	27	46	13	2	186	63.91	6	
Soil fertility loss	26	45	11	2	179	61.51	7	
Drinking water scarcity	29	38	11	1	174	59.79	8	
Gulley formation	24	41	13	3	167	57.39	9	
Crop pests	30	8	37	27	143	49.14	10	
Resource based conflict	17	9	33	39	102	35.05	11	Tabl
Human and livestock diseases	17	7	30	37	95	32.64	12	
Frost	17	4	25	49	84	28.86	13	Climate change
Land slide	1	2	6	90	13	4.46	14	perception household
Notes: 0: No perception; 1: Low perception; 2	2: Mediu	ım perc	eption;	and 3: F	ligh percepti	ion		Sin

Adaptation strategies to climate change risks

**IICCSM** associated with the variations in socio-demographic and external factors. This finding is consistent with the literature, which shows that households' perceptions are influenced by 15.5 individual risk aversion and socio-economic characteristics (Frondel et al., 2017; Sullivan-Wiley and Gianotti, 2017). Accordingly, from the CCRPI, the values varied, ranging from 2.65 to 92.99 (Lay Gavint), 3.41 to 92.02 (Tach Gavint) and 4.46 to 94.50 (Simada), which demonstrates that households' perceptions were heterogeneous. Households living in Simada (Woyna Dega agroecology) and Tach Gavint (Dega agroecology) perceived more 612 climate change risks than households in Lay Gavint (*High Dega* agroecology). This could be associated with the probability of the incidence of potentially dangerous climate change risks in the area. However, most of the households belonged to medium to high perception index values in Lav Gavint (48.06 to 92.99), in Tach Gavint (48.71 to 92.02) and in Simada (49.14 to 94.50) and fewer belonged to low and medium perception index values (2.65 to 31.40 for Lay Gavint, 3.41 to 44.44 for Tach Gavint and 4.46 to 35.05 for Simada). Moreover, the results of KIIs and FGDs also revealed that the aggregated responses from households matched the estimated index values for each climate change risk.

#### 3.4 Households' adaptation strategies

The study found eight adaptation strategies practiced by households in the study area (Table 7). Adjusting crop planting dates was the most widely used (84% households) adaptation strategy by farmers in the study area. This is perhaps because adjusting crop planting dates is a cheaper practice compared to other adaptation strategies. Similar result was reported by Alemayehu and Bewket (2017). Kahsay et al. (2019) and Getahun et al. (2021) in different parts of Ethiopia. Terracing was the second most adopted strategy by farmers (82% of households), ranging between 76% in Simada and 83% in Tach Gayint and 87% in Lay Gavint. This is partly a result of the government-led conservation activities in the country as a whole. Crop diversification was the third most (78% of households) adopted strategy by farmers; it was used by 70% of households in Lay Gayint, 77% of households in Tach Gayint and 87% of households in Simada. The other strategies were tree planting (75% of households), use of improved crop seeds (67% of households) and use of drought tolerant crop varieties (51% of households). Off-farm activities (26% of households) and the use of water harvesting/irrigation (12%, of households) were the least used adaptation strategies by households in the study area. Participants in the FGD noted that, despite irrigation being one of the most crucial adaptation measures for managing the risks of climate change, low irrigation potential and a lack of financial resources are two of the major obstacles to adaptation.

Adaptation strategies	Lay Gayint	Respondents Tach Gayint	Simada	Mean	F	Significar
Crop diversification	70	77	87	78	4.3	0.014*
Off-farm activities	34	23	21	26	3.2	0.040*
Terracing	87	83	76	82	2.3	0.104
Improved seed	65	68	69	67	0.2	0.820
Tree planting	76	74	75	75	0.6	0.545
Adjusting crop planting dates	84	81	88	84	0,8	0.443
Water harvesting/Irrigation	9	13	13	12	0.8	0.447
Drought tolerant crop	43	50	60	51	3.3	0.036*
Note: * Significant at $\alpha$ 0.05 lev	rel					

Table 7.Adaptationstrategies used bhouseholds in thstudy area

A significant difference was found between districts in the following adaptation strategies: off-farm activities [F (2,349) = 3.2 and p = 0.040], crop diversification [F (2,349) = 4.3 and p = 0.014] and drought tolerant crop [F (2,349) = 3.3 and p = 0.036]. A Tukey's post hoc test revealed a statistically significant difference in off-farm activities, crop diversification and planting drought-tolerant crop types among the adaptation strategies in the study area between Lay Gayint and Simada districts (p < 0.05) compared to Tach Gayint district. This difference reconfirms the fact that adaptation strategies are location-specific and, thus, differ between localities (Dendir and Simane, 2021).

#### 3.5 Links between adaptation strategies and perceived/experienced climate risks

*3.5.1 Adjusting crop planting dates.* Early sowing dates increase crop production compared to the base line planting dates and a delayed sowing date with rainfed or irrigation (Getachew *et al.*, 2021). However, early sowing dates were more effective when applied with irrigation than when applied with rain. A similar study found that early sowing dates are important for early maturing crops (Akinseye *et al.*, 2020).

According to FGD participants, onset and offset dates for both the main rainy season (June to September, called *Kiremt*) and the short rainy season (March to May, called *Belg*) had become highly variable in recent years, especially with remarkable delays in the onset times. Participants noted that the *Belg* production season had been lost, and the *Kiremt* rainfall had become insufficient for their agricultural production. The *Belg* rains are critical for not only Belg season production but also land preparation for the main season crops (also known as *Meher* season). Hence, the decline in *Belg* rains has an impact on both *Belg* and *Meher* season production, especially long-cycle crops. As a result of the changes in rainfall pattern, participants reported that crop planting dates had been adjusted, and land ploughing frequency had been reduced. The reduction of ploughing frequency often leads to increased occurrence of weeds. The timing of farmland preparation and sowing is adjusted to coincide with the arrival of sufficient rainfall. Land preparation for all Meher season crops, as well as planting dates for long-cycle crops like maize and sorghum, had been set for May from the earlier usual planting dates of April. Similarly, planting dates for tef (Eragrotis teff) had been shifted to late June, from its earlier usual planting date in the study area of early June. However, FGD and KII participants indicated that because the rainy season is unpredictable, adjusting crop planting dates has become more challenging in recent years.

3.5.2 Terracing. A study conducted by Alemayehu and Bewket (2017) and Bewket (2012) revealed that soil and water conservation measures are mostly undertaken by the government through its annual community mobilisation for watershed management program, in which each household contributed 30–60 days of free labour in different parts of Ethiopia. In the study area, terracing was found to be the second most important adaptation strategy, as indicated by the number of households who reported to have used it. Terraces provide a variety of ecological services, such as reducing runoff and silt, as well as increasing grain yields and soil moisture content. Furthermore, terracing can help to conserve plant biodiversity on a local scale. Hence, its use mitigates the negative impacts of rainfall variability, which is a growing challenge in the study area because of climate change. However, as terraces age, a variety of drawbacks emerge, including water circulation interference and the development of major environmental problems caused by badly built or unmanaged terraces, where average runoff and soil loss can be one to five times that of well-managed terraces (Deng *et al.*, 2021).

3.5.3 Crop diversification. Several studies suggest convincing evidence of how the efficient use of agrobiodiversity can result in improved livelihood outcomes using a variety

Adaptation strategies to climate change risks IJCCSM 15,5 of strategies that can be used in any combination. For instance, Raseduzzaman and Jensen (2017) confirmed that intercropping lowers the possibility of a complete crop failure, can diversify small-scale farmers' diets and increase their food security and can help crop production adapt to climate change. Moreover, different cultivars of the same crop can be mixed together in a field to reduce pest and disease impacts on crops and increase production both in space and over time (Nankya *et al.*, 2017; Vernooy, 2022).

According to findings from FGDs and KIIs, households in the study area received advice from extension agents to diversify their crops. For instance, farmers in Simada were reportedly encouraged to grow Mung bean (*Vigna radiate*) locally known as *Masho*. Mung bean is a self-pollinated, short-duration diploid legume crop with high nutritional properties and nitrogen-fixing potential and a cash crop that pays better than cereals. Farmers in the area were also encouraged to adopt new varieties of sorghum (known as *Girana-1*) and tef (known as *Cross-37*), both of which are said to be early maturing and adapted to moisturedeficit conditions. *Quncho*, an improved variety of tef that has good tolerance to both drought and waterlogging conditions and suffers relatively little from diseases and pests, has been grown by nearly half of the farmers in Simada. *Quncho* is an improved variety of tef which has a good tolerance for both drought and waterlogging conditions as well as to diseases and pests.

3.5.4 Tree planting. Planting trees was, as described above, one of the adaptation strategies used in the study area. Eucalyptus was the most planted tree type, and it is an important cash crop in the area. Besides its climate adaptation benefits, tree planting is preferred for its lower labour demand particularly once it is planted. A study conducted by Alemayehu and Bewket (2018) confirmed that households are transforming their farmlands into eucalyptus tree despite some reservations from local experts that eucalyptus planting may have an impact on future crop production in the central highlands of Ethiopia. Moreover, in the Raya Azebo district of Ethiopia, Sertse *et al.* (2021) noted that households use tree planting as an agroforestry practice and have the option of selling the trees in times of climate change shocks. FGDs and KIIs participants reported that eucalyptus trees offer protection against the negative impacts of climate variability and support them in managing shocks to their way of life.

#### 4. Conclusion

This study assessed farmers' perceptions of climate change risks and their adaptation strategies in the northwest highlands of Ethiopia. We found that recurrent drought, delayed onset and early cessation of rainfall and food insecurity were the major climate change risks perceived by households. Adaptation strategies used by the households included adjusting crop planting dates, crop diversification, terracing, tree planting and cultivating droughttolerant crop varieties, among others. Statistically significant difference was found between the districts in their use of adaptation strategies; the difference being in the use of off-farm activities, crop diversification and planting drought-tolerant crop types between Lay Gavint and Simada compared to Tach Gayint. The results from this study are important for local decision-makers, as they seek to support adaptation strategies that improve livelihoods of households, while the local climate is changing. There is an opportunity to enhance the climate change risk perception and adaptation strategies of households to climate-related issues in the study area. Households with fewer adaptation strategy may be more exposed to climatic threats and require further attention to strengthen their adaptation responses. Our recommendations are that (a) future policy initiatives both by government and nongovernmental organisations should be agroecology-specific and incorporate the study area during policy design given the peculiar environmental conditions faced by these households;

(b) decision-makers should integrate households' perceptions of climate change risks and locally used adaptation strategies to facilitate their transition to improve adaptation and sustainability; (c) adaptation plans and risk communication techniques need to be developed to increase the risk perception and adaptation responses of climate change in the study area; and (d) there is a need for further research on climatic change risk perception and adaptation strategies among demographic and socioeconomic characteristics in the study area, such as gender, age, education level and income.

Adaptation strategies to climate change risks

#### Notes

- 1. Kebele is the lowest administrative unit in Ethiopia.
- 2. Regional refers to one of the federating states of Ethiopia.

#### References

- Abid, M., Schilling, J., Scheffran, J. and Zulfiqar, F. (2016), "Climate change vulnerability, adaptation and risk perceptions at farm level in Punjab, Pakistan", *Science of the Total Environment*, Vol. 35, pp. 447-460.
- Ado, A.M., Savadogo, P., Pervez, A. and Mudimu, G.T. (2019), "Farmers' perceptions and adaptation strategies to climate risks and their determinants: insights from a farming community of Aguie district in Niger", *GeoJournal*, Vol. 85 No. 4, pp. 1075-1095.
- Ahmed, Z., Guha, G.S., Shew, A.M. and Alam, G.M. (2021), "Climate change risk perceptions and agricultural adaptation strategies in vulnerable riverine char islands of Bangladesh", *Land Use Policy*, Vol. 103, p. 105295.
- Akinseye, F.M., Ajeigbe, H.A., Traore, P.C., Agele, S.O., Zemadim, B. and Whitbread, A. (2020), "Improving sorghum productivity under changing climatic conditions: a modelling approach", *Field Crops Research*, Vol. 246, p. 107685.
- Alam, G.M., Alam, K. and Mushtaq, S. (2017), "Climate change perceptions and local adaptation strategies of hazard-prone rural households in Bangladesh", *Climate Risk Management*, Vol. 17, pp. 52-63.
- Alemayehu, A. and Bewket, W. (2017), "Smallholder farmers' coping and adaptation strategies to climate change and variability in the Central highlands of Ethiopia", *Local Environment*, Vol. 22 No. 7, pp. 825-839.
- Alemayehu, A. and Bewket, W. (2018), "Trees and rural households' adaptation to local environmental change in the Central highlands of Ethiopia", *Journal of Land Use Science*, Vol. 13 Nos 1/2, pp. 130-145.
- Ali, A. and Erenstein, O. (2017), "Assessing farmer use of climate change adaptation practices and impacts on food security and poverty in Pakistan", *Climate Risk Management*, Vol. 16, pp. 183-194.
- Alves, F., Leal Filho, W., Casaleiro, P., Nagy, G.J., Diaz, H., Al-Amin, A.Q., de Andrade, J., Hurlbert, M., Farooq, H., Klavins, M. and Saroar, M. (2020), "Climate change policies and agendas: facing implementation challenges and guiding responses", *Environmental Science and Policy*, Vol. 104, pp. 190-198.
- Antwi-Agyei, P. and Nyantakyi-Frimpong, H. (2021), "Evidence of climate change coping and adaptation practices by smallholder farmers in Northern Ghana", *Sustainability*, Vol. 13 No. 3, p. 1308.
- Aven, T. (2016), "Risk assessment and risk management: review of recent advances on their foundation", *European Journal of Operational Research*, Vol. 253 No. 1, pp. 1-13.
- Behailu, G., Ayal, D.Y., Zeleke, T.T., Ture, K. and Bantider, A. (2021), "Comparative analysis of meteorological records of climate variability and farmers' perceptions in Sekota Woreda, Ethiopia", *Climate Services*, Vol. 23, p. 100239.

IJCCSM 15,5	Belay, A., Recha, J.W., Woldeamanuel, T. and Morton, J.F. (2017), "Smallholder farmers' adaptation to climate change and determinants of their adaptation decisions in the Central Rift Valley of Ethiopia", Agriculture and Food Security, Vol. 6 No. 1, pp. 1-13.
	Berger, T., Troost, C., Wossen, T., Latynskiy, E., Tesfaye, K. and Gbegbelegbe, S. (2017), "Can smallholder farmers adapt to climate variability, and how effective are policy interventions? Agent-based simulation results for Ethiopia", <i>Agricultural Economics</i> , Vol. 48 No. 6, pp. 693-706.
616	Bewket, W. (2012), "Climate change perceptions and adaptive responses of smallholder farmers in Central highlands of Ethiopia", <i>International Journal of Environmental Studies</i> , Vol. 69 No. 3, pp. 507-523.
	Bewket, W. and Alemu, D. (2011), "Farmers' perceptions of climate change and its agricultural impacts in the Abay and Baro-Akobo river basins, Ethiopia", <i>Ethiopian Journal of Development Research</i> , Vol. 33 No. 1, pp. 1-28.
	Cortés, S., Burgos, S., Adaros, H., Lucero, B. and quirós-Alcalá, L. (2021), "Environmental health risk perception: adaptation of a population-based questionnaire from Latin America", <i>International Journal of Environmental Research and Public Health</i> , Vol. 18 No. 16, p. 8600.
	Creswell, W.J. and Creswell, J.D. (2018), "Research design: qualitative, quantitative and mixed methods approaches", <i>Journal of Chemical Information and Modelling</i> , Vol. 53, pp. 300-303.
	Cullen, A.C., Anderson, C.L., Biscaye, P. and Reynolds, T.W. (2018), "Variability in cross-domain risk perception among smallholder farmers in Mali by gender and other demographic and attitudinal characteristics", <i>Risk Analysis</i> , Vol. 38 No. 7, pp. 1361-1377.
	Dendir, Z. and Simane, B. (2021), "Farmers' perceptions about changes in climate variables: perceived risks and household responses in different agroecological communities, Southern Ethiopia", <i>Climate Services</i> , Vol. 22, p. 100236.
	Deng, C., Zhang, G., Liu, Y., Nie, X., Li, Z., Liu, J. and Zhu, D. (2021), "Advantages and disadvantages of terracing: a comprehensive review", <i>International Soil and Water Conservation Research</i> , Vol. 9 No. 3, pp. 344-359.
	Dorward, P., Osbahr, H., Sutcliffe, C. and Mbeche, R. (2020), "Supporting climate change adaptation using historical climate analysis", <i>Climate and Development</i> , Vol. 12 No. 5, pp. 469-480.
	Fahad, S. and Jing, W. (2018), "Evaluation of Pakistani farmers' willingness to pay for crop insurance using contingent valuation method: the case of Khyber Pakhtunkhwa province", <i>Land Use Policy</i> , Vol. 72, pp. 570-577.
	Fahad, S. and Wang, J. (2018), "Farmers' risk perception, vulnerability, and adaptation to climate change in rural Pakistan", <i>Land Use Policy</i> , Vol. 79, pp. 301-309.
	Frondel, M., Simora, M. and Sommer, S. (2017), "Risk perception of climate change: empirical evidence for Germany", <i>Ecological Economics</i> , Vol. 137, pp. 173-183.
	Gebru, G.W., Ichoku, H.E. and Phil-Eze, P.O. (2020), "Determinants of smallholder farmers' adoption of adaptation strategies to climate change in Eastern Tigray national regional state of Ethiopia", <i>Heliyon</i> , Vol. 6 No. 7, p. e04356.
	Getachew, B. (2018), "Trend analysis of temperature and rainfall in South Gonder zone, Amhara Ethiopia", <i>Journal of Degraded and Mining Lands Management</i> , Vol. 5 No. 2, pp. 1111-1125.
	Getachew, F., Bayabil, H.K., Hoogenboom, G., Teshome, F.T. and Zewdu, E. (2021), "Irrigation and shifting planting date as climate change adaptation strategies for Sorghum", <i>Agricultural Water</i> <i>Management</i> , Vol. 255, p. 106988.
	Getahun, A.B., Ayal, D.Y., Ture, K. and Zeleke, T.T. (2021), "Determinants of climate variability adaptation strategies: a case of Itang special district, Gambella region, Ethiopia", <i>Climate</i> <i>Services</i> , Vol. 23, p. 100245.
	Hasibuan, A.M., Gregg, D. and Stringer, R. (2020), "Accounting for diverse risk attitudes in measures of risk perceptions: a case study of climate change risk for small-scale citrus farmers in Indonesia", <i>Land Use Policy</i> , Vol. 95, p. 104252.

- Hurni, H., Berhe, W.A., Chadhokar, P., Daniel, D., Gete, Z., Grunder, M. and Kassaye, G. (2016), "Soil and water conservation in Ethiopia: guidelines for development agents", *2nd Rev. ed*, Bern, Switzerland: Centre for Development and Environment (CDE), University of Bern, with Bern Open Publishing (BOP).
- Intergovernmental Panel for Climate Change (IPCC) (2018), Annex I: Glossary [Matthews, J.B.R. (ed.)]. in: Global Warming of 1.5°C. An IPCC Special Report on the Impacts of Global Warming of 1.5°C above Pre-Industrial Levels and Related Global Greenhouse Gas Emission Pathways, in the Context of Strengthening the Global Response to the Threat of Climate Change, Sustainable Development, and Efforts to Eradicate Poverty, Cambridge University Press, Cambridge, UK and New York, NY. pp. 541-562.
- Iqbal, M.A., Ping, Q., Abid, M., Kazmi, S.M.M. and Rizwan, M. (2016), "Assessing risk perceptions and attitude among cotton farmers: a case of Punjab province, Pakistan", *International Journal of Disaster Risk Reduction*, Vol. 16, pp. 68-74.
- Kahsay, H.T., Guta, D.D., Birhanu, B.S. and Gidey, T.G. (2019), "Farmers' perceptions of climate change trends and adaptation strategies in semiarid highlands of Eastern Tigray, Northern Ethiopia", *Advances in Meteorology*, Vol. 2019, pp. 1-13.
- Khanal, U., Wilson, C., Hoang, V.N. and Lee, B. (2018), "Farmers' adaptation to climate change, its determinants and impacts on rice yield in Nepal", *Ecological Economics*, Vol. 144, pp. 139-147.
- Khanal, U., Wilson, C., Rahman, S., Lee, B.L. and Hoang, V.N. (2021), "Smallholder farmers' adaptation to climate change and its potential contribution to UN's sustainable development goals of zero hunger and no poverty", *Journal of Cleaner Production*, Vol. 281, p. 124999.
- Kothari, C.R. (2004), *Research Methodology: Methods and Techniques*, 2nd ed., New Age International Publishers, Jaipur.
- Lai, C.H., Liao, P.C., Chen, S.H., Wang, Y.C., Cheng, C. and Wu, C.F. (2021), "Risk perception and adaptation of climate change: an assessment of community resilience in rural Taiwan", *Sustainability*, Vol. 13 No. 7, p. 3651.
- Li, J., Bao, C. and Wu, D. (2018), "How to design rating schemes of risk matrices: a sequential updating approach", *Risk Analysis*, Vol. 38 No. 1, pp. 99-117.
- Likinaw, A., Alemayehu, A. and Bewket, W. (2022), "Local-scale climate variability and trends in a vulnerable rural landscape, northwest Ethiopia", *Malaysian Journal of Tropical Geography*, Vol. 48 No. 1, pp. 19-44.
- Marie, M., Yirga, F., Haile, M. and Tquabo, F. (2020), "Farmers' choices and factors affecting adoption of climate change adaptation strategies: evidence from North-Western Ethiopia", *Heliyon*, Vol. 6 No. 4, p. e03867.
- Mertz, O., Mbow, C., Reenberg, A. and Diouf, A. (2009), "Farmers' perceptions of climate change and agricultural adaptation strategies in rural Sahel", *Environmental Management*, Vol. 43 No. 5, pp. 804-816.
- Mulwa, C., Marenya, P. and Kassie, M. (2017), "Response to climate risks among smallholder farmers in Malawi: a multivariate probit assessment of the role of information, household demographics, and farm characteristics", *Climate Risk Management*, Vol. 16, pp. 208-221.
- Nankya, R., Mulumba, J.W., Caracciolo, F., Raimondo, M., Schiavello, F., Gotor, E., . . . Jarvis, D.I. (2017), "Yield perceptions, determinants and adoption impact of on farm varietal mixtures for common bean and banana in Uganda", *Sustainability*, Vol. 9 No. 8, p. 1321.
- Ndamani, F. and Watanabe, T. (2017), "Determinants of farmers' climate risk perceptions in agriculture", *A Rural Ghana Perspective. Water*, Vol. 9 No. 3, p. 210.
- Paul, C.J., Jeuland, M.A., Godebo, T.R. and Weinthal, E. (2018), "Communities coping with risks: household water choice and environmental health in the Ethiopian Rift Valley", *Environmental Science and Policy*, Vol. 86, pp. 85-94.

Adaptation strategies to climate change risks

IJCCSM 15,5	Raseduzzaman, M.D. and Jensen, E.S. (2017), "Does intercropping enhance yield stability in arable crop production? A meta-analysis", <i>European Journal of Agronomy</i> , Vol. 91, pp. 25-33.
10,0	Sarker, M.N.I., Wu, M., Alam, G.M. and Shouse, R.C. (2020), "Life in riverine islands in Bangladesh: local adaptation strategies of climate vulnerable riverine island dwellers for livelihood resilience", <i>Land Use Policy</i> , Vol. 94, p. 104574.
618	Schneiderbauer, S., Pisa, P.F., Delves, J.L., Pedoth, L., Rufat, S., Erschbamer, M., Thaler, T., Carnelli, F. and Granados-Chahin, S. (2021), "Risk perception of climate change and natural hazards in global Mountain regions: a critical review", <i>Science of the Total Environment</i> , Vol. 784, p. 146957.
	Sertse, S.F., Khan, N.A., Shah, A.A., Liu, Y. and Naqvi, S.A.A. (2021), "Farm households' perceptions and adaptation strategies to climate change risks and their determinants: evidence from Raya Azebo district, Ethiopia", <i>International Journal of Disaster Risk Reduction</i> , Vol. 60, p. 102255.
	Skovdal, M. and Cornish, F. (2015), <i>Qualitative Research for Development: A Guide for Practitioners</i> , Practical Action Publishing, Rugby.
	Sofoluwe, N.A., Tijani, A.A. and Baruwa, O.I. (2011), "Farmers' perception and adaptation to climate change in Osun state, Nigeria", <i>African Journal of Agricultural Research</i> , Vol. 6 No. 20, pp. 4789-4794.
	Sullivan-Wiley, K.A. and Gianotti, A.G.S. (2017), "Risk perception in a multi-hazard environment", <i>World Development</i> , Vol. 97, pp. 138-152.
	Tesfaye, W. and Seifu, L. (2016), "Climate change perception and choice of adaptation strategies: empirical evidence from smallholder farmers in East Ethiopia", <i>International Journal of Climate</i> <i>Change Strategies and Management</i> , Vol. 8 No. 2, pp. 253-270.
	Tripathi, A. and Mishra, A.K. (2017), "Knowledge and passive adaptation to climate change: an example from Indian farmers", <i>Climate Risk Management</i> , Vol. 16, pp. 195-207.
	Van der Linden, S. (2017), "Determinants and measurement of climate change risk perception, worry, and concern", <i>The Oxford Encyclopedia of Climate Change Communication</i> , Oxford University Press, Oxford, pp. 1-53.
	Vernooy, R. (2022), "Does crop diversification lead to climate-related resilience? Improving the theory through insights on practice", Agroecology and Sustainable Food Systems, Vol. 46 No. 6, pp. 877-901.
	Zamasiya, B., Nyikahadzoi, K. and Mukamuri, B.B. (2017), "Factors influencing smallholder farmers'

Zamasiya, B., Nyikanadzoi, K. and Mukamuri, B.B. (2017), Factors influencing smallholder farmers' behavioural intention towards adaptation to climate change in transitional climatic zones: a case study of Hwedza district in Zimbabwe", *Journal of Environmental Management*, Vol. 198, pp. 233-239.

#### **Corresponding author**

Aimro Likinaw can be contacted at: aimro2005@gmail.com

For instructions on how to order reprints of this article, please visit our website: **www.emeraldgrouppublishing.com/licensing/reprints.htm** Or contact us for further details: **permissions@emeraldinsight.com**